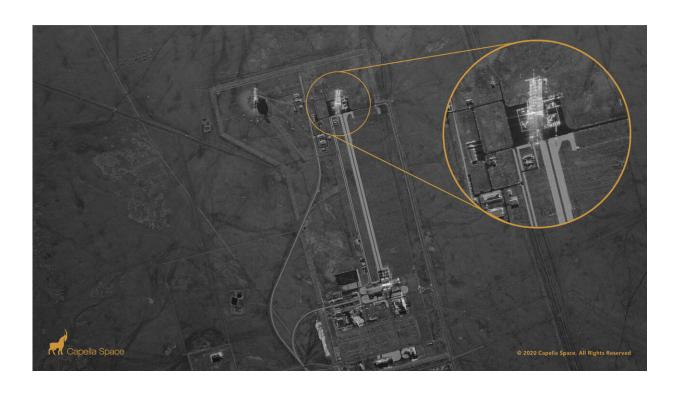


Satellite uses SAR imagery to capture world's sharpest images

December 19 2020, by Peter Grad



Above: Capella's new Spot imagery captures the Jiuquan Launch Center where China recently launched its new commercial CERES-1 rocket. The spaceport's launch pad areas and vertical assembly area are clearly visible in the radar image and a zoomed in version shows a closeup of the launch pad. Credit: Capella Space

A satellite carrying a camera that is so powerful it can capture an image of virtually any object on Earth with crystal-clear resolution is now



offering its services to the public.

The Capella-2 satellite, developed by San Francisco-based Capella Space, uses synthetic aperture radar (SAR) technology to obtain supersharp photos for use by military, environmental, energy and law enforcement sources. Even regular folks can sign up online to have a photo taken of any spot on the planet (provided they first obtain clearance from the U.S. International Traffic in Arms Regulations).

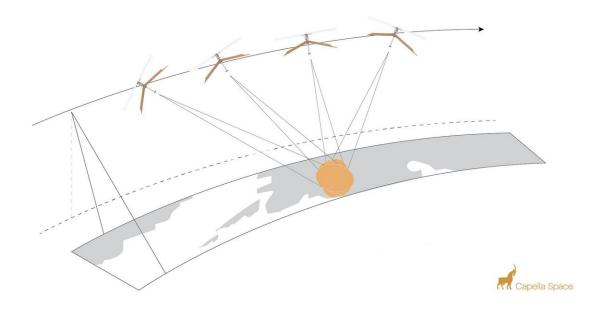
With a capacity to identify objects as small as 50 cm x 50 cm (roughly 20 inches x 20 inches), Capella's breakthrough technology makes it the highest-resolution satellite camera in the world. It exceeds the resolutions of its nearest competition—there are few competitors in the field of SAR photography—which can identify only those objects no smaller than about five meters, or just under 200 inches.

One way Capella differs from all competition using SAR and regular optical photographic processing is that images can be captured day or night, and regardless of <u>weather conditions</u>.

"It turns out that half of the world is in nighttime, and half of the world, on average, is cloudy," said CEO Payam Banazadeh, a former system engineer at the NASA Jet Propulsion Laboratory. "When you combine those two together, about 75 percent of Earth, at any given time, is going to be cloudy, nighttime, or it's going to be both."



Spotlight Mode



Above: The metallic refining units and piping brightly reflect radar signals at ExxonMobil's Singapore Chemical plant on Jurong Island. Very high resolution zoomed in views show the granular features of an oil tanker docked near floating roof storage tanks. Credit: Capella Space

Banazadeh said his goal for the past four years of research was to create "a new tool for humanitarian work and human progress." Capella 2, he said, "allows us to monitor our planet in all-weather and in all-light conditions and to do so reliably and transparently."


Interestingly, Banazadeh was motivated by tragedy. He said he was frustrated with agonizingly slow global efforts to track down the wreckage of Malaysian Air Flight 370 that killed all 239 aboard after it mysteriously disappeared in 2014. No cause was ever confirmed.



"Governments around the world sent ships and vessels to look for this plane, and the tragedy took forever to play out," Banazadeh said. "I remember watching TV and thinking, 'We've failed as Homo sapiens if a massive plane has gone missing with 280 fellow human beings on it and we have no idea where it went missing, what happened, and what's going on."

He said three is a need "to do better at tracking things" and to "be better at understanding the planet we live on."

One satellite is in orbit now, but the company plans to launch two more aboard SpaceX in the near future. Government contracts, including one with the U.S. Navy, will soon bring several more to the fleet.



Above: The Aksum Airport was heavily damaged during the Ethiopian Tigray conflict. Capella's very high-resolution Spot image identifies 23 trenches dug perpendicularly across the runway to prevent its usage. A closeup shows the



trenches and debris highly contrasted against the dark tarmac. Credit: Capella Space

Early reports this week erroneously indicated the Capella is so powerful it can see through buildings. Banazadeh quickly took to social media to put that rumor to rest.

"Vaccines don't contain microchips and SAR can't see through walls into your <u>living room!!!</u>" He said in a Twitter post Friday.

But it is powerful enough to monitor wildfires, oil dredging operations, regions devastated by <u>climate change</u> and illegal poaching.

"SAR allows us, our first responders, our policy makers, and the world to see," Banazadeh said. "That is critical."

More information: www.capellaspace.com/capella-u ... mercial-sar-imagery/

© 2020 Science X Network

Citation: Satellite uses SAR imagery to capture world's sharpest images (2020, December 19) retrieved 25 April 2024 from

https://techxplore.com/news/2020-12-satellite-sar-imagery-capture-world.html

This document is subject to copyright. Apart from any fair dealing for the purpose of private study or research, no part may be reproduced without the written permission. The content is provided for information purposes only.